

### 5DMuPLIS 5 Dimensional Multi-Purpose Land Information System

## **5D MuPLIS** 5D CADASTRE GIS





ΕΣΠΑ 2007-2013, Δράση«Διμερής Ε&Τ Συνεργασία Ελλάδας- Ισραήλ 2013-2015» ΥΠΟΥΡΓΕΙΟ ΠΑΙΔΕΙΑΣ ΚΑΙ ΘΡΗΣΚΕΥΜΑΤΩΝ Γ.Γ.Ε.Τ. ΕΥΔΕ - ΕΤΑΚ

### **Presentation Topics**

- Introduction
  - 3D GIS in the Cloud Proposes and Uses
  - 3D Cadastre GIS: Previous R&D Highlights
- Project Objectives and challenges
- 3D GIS in the cloud and 3D Cadastre
- What Next?
- Live Demo



## What is 3D GIS in the Cloud?

The web GIS platform of 5D MuPLIS Technology and key features

- Purely web application for publishing GIS data over the web on 3D
- Cloud computing approach
- Server side rendering based technology
- Convert data/projects from 2D to 3D in few steps
- Viewing, analyzing and exploring in 3D
- Support for most common data formats and Geo-Spatial protocol
- Includes additional new features such as 3D buffer, 3D Parcel, Pipeline, Manhole,
- Available for iPad and mobile devices






## 3D GIS in the cloud: main purposes

#### **City Planning**









**3D Cadastre** 





Highways and roads

Upper and underground infrastructure

## Past and current 3D cadaster R&D in Israel



- 2004 Survey Of Israel (SOI) R&D
  - Proposed solution to 3D Cadastre spatial registration by subdividing the surface space into spatial sub-parcels
- 2009 Sivan Design (for SOI)
  - Proposed solution for integration of 3D Cadastre in GIS Multi-Layers Model
- 3D Cadastre GIS pilot with SOI
  - Implementation of 3D Cadastre pilot based on Sivan Design "3D GIS in the Cloud"

All R&Ds enable current state land registration continuance in the future while 3D Cadastre development will be additive

## **Project Objectives**



#### • Main objective:

"Design and develop 5D Cadastre GIS system that will provide full solution to 5D Cadastre management for public and private organizations"

#### • The product:

An Add-on to 3D GIS in the Cloud (Prototype level) that will enable to support Lands and Properties managements at 5 dimension: X, Y, Z, Time and Scale

• First phase objectives:

"Define Functional Requirements to 3D Cadastre GIS,

design and develop spatial database to store 3D Cadastre data"

### **Project challenges**

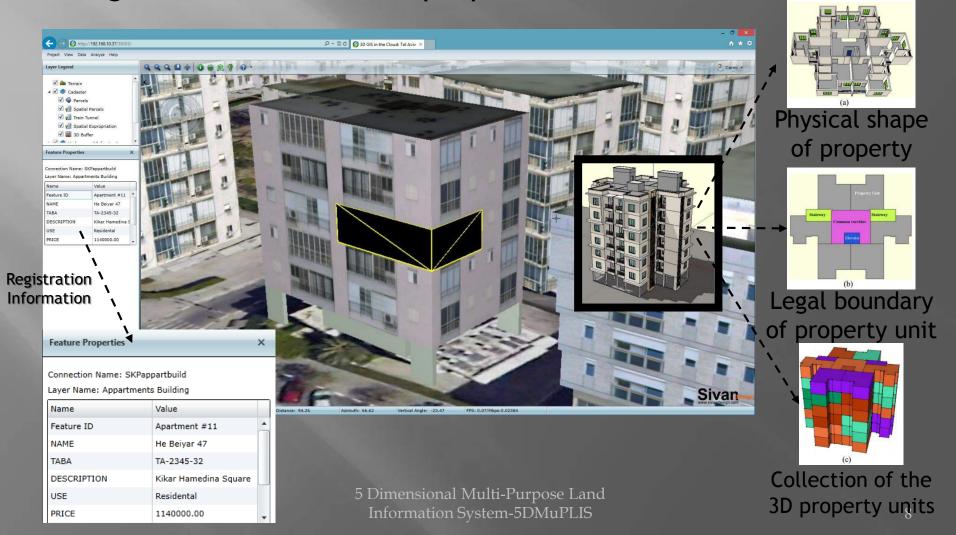


It is a challenge to design and create GIS platforms that can fully support a 3D cadastre

- How to view and manage a 3D Parcels in GIS?
  - Issues in its geometry, topology, database, reparcellation...
  - Integration with existing 2D layers and data structure
- Requires hi level accuracy
- Dealing with large scale data and area
- Discrepancy between surfaces and topography to man-made objects (bridges, tunnels)
- Visibility / Invisibility issues
- Requires knowledge in geodesy, geometry, databases, CAD, information systems, process analysis...and of course GIS

# What to include in a 3D Cadastre GIS?

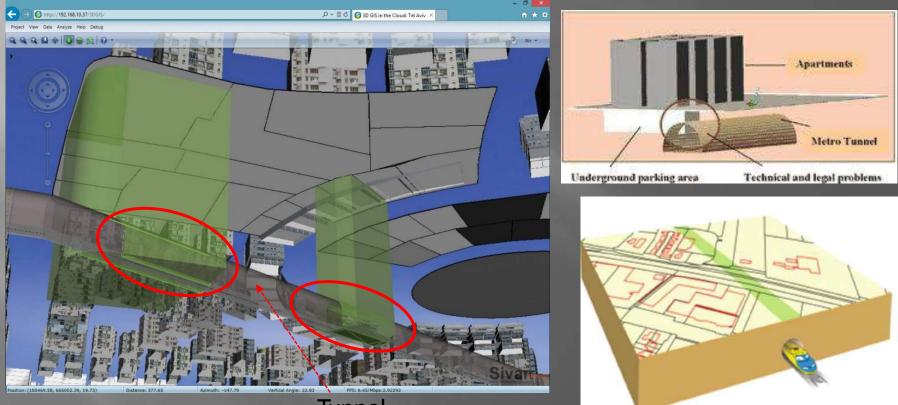
Registration of common properties / households



## What to include in a 3D Cadastre GIS?



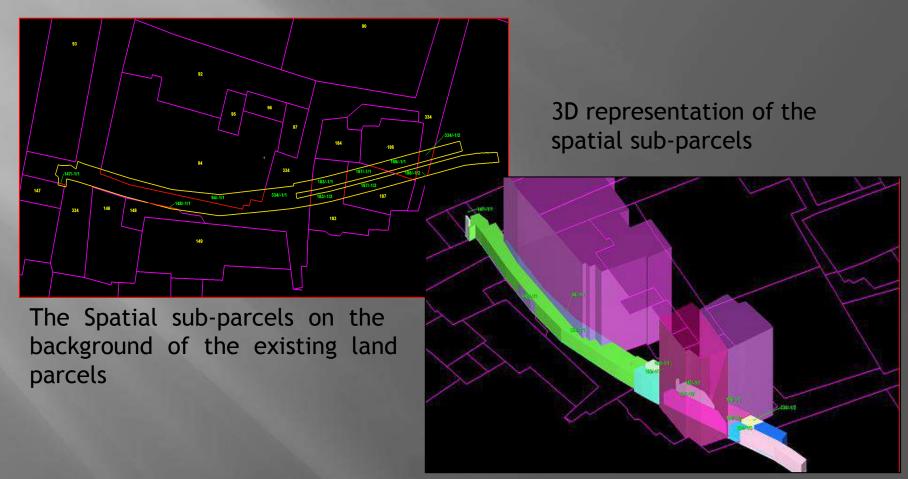
- Spatial sub-parcel and sub-surface expropriation
  - Spatial calculation and display of sub surface expropriation



## What to include in a 3D Cadastre



• Spatial registration plan: from AutoCAD to 3D GIS feature



# 3D GIS In the Cloud and 3D Cadastre

ret Isr\_3013

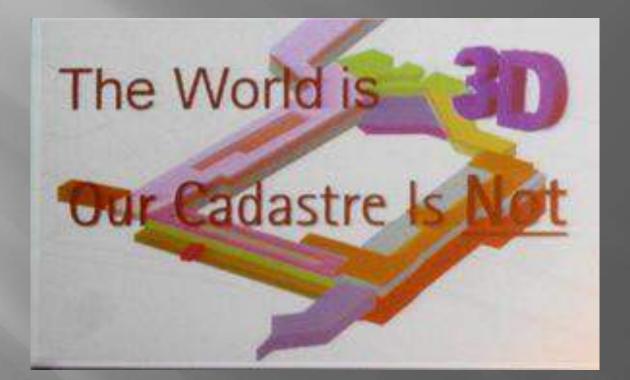
- **Regulation Administration** 
  - 3D capabilities and visualizations
    - Store and manage 3D Cadastre data
    - Compare between existing or planned design to a specific area regulation
    - Easily understand complex urban planning regulations as 3D visualization
- Web application

•

- Support local governments in achieving planning consents with relevant communities
- Inform residents about new regulations to facilitate an early feedback

### **3D Cadastre GIS**





### Thank you! Live Demo...

